VSMP GENERAL PERMIT FOR SMALL MUNICIPAL SEPARATE STORM SEWER SYSTEMS PERMIT NUMBER: VAR040053

Permit Year 5 Annual Report Reporting Period: July 1, 2012 - June 30, 2013



Submitted October 1, 2013

City of Winchester, Virginia Rouss City Hall Public Services Department 15 North Cameron Street Winchester, VA 22601

CERTIFICATION

I certify under penalty of law that this document and all attachments were prepared under my direction or supervision in accordance with a system designed to assure that qualified personnel properly gather and evaluate the information submitted. Based on my inquiry of the person or persons who manage the system, or those persons directly responsible for gathering the information, the information submitted is, to the best of my knowledge and belief, true, accurate, and complete. I am aware that there are significant penalties for submitting false information, including the possibility of fine and imprisonment for knowing violations.

Dale Iman	City Manager
Name	Title
Signature	

Table of Contents

1.0			
	1.1 Backgrou	and Information	2
2.0	Status of Con	appliance within the Reporting Period (July 1, 2012-June 30, 2013)	3
		ducation and Outreach on Stormwater Impacts	
	2.1.1	BMP 1.1	
	2.1.2	BMP 1.2	6
	2.1.3	BMP 1.3	
	2.1.4	BMP 1.4	6
	2.1.5	BMP 1.5	7
	2.2 Public In	volvement/Participation	7
	2.2.1	BMP 2.1	8
	2.2.2	BMP 2.2	8
	2.3 Illicit Dis	scharge Detection and Elimination	8
	2.3.1	BMP 3.1	10
	2.3.2	BMP 3.2	11
	2.3.3	BMP 3.3	11
	2.3.4	BMP 3.4	11
	2.3.5	BMP 3.5	11
	2.3.6	BMP 3.6	12
	2.4 Construc	etion Site Stormwater Runoff Control	12
	2.4.1	BMP 4.1	13
	2.4.2	BMP 4.2	13
	2.4.3	BMP 4.3	13
	2.4.4	BMP 4.4	13
	2.4.5	BMP 4.5	13
	2.5 Post-con	struction Stormwater Management in New Development and	
	Redevelo	ppment	13
	2.5.1	BMP 5.1	14
	2.5.2	BMP 5.2	14
	2.6 Pollution	Prevention/Good Housekeeping for Municipal Operations	15
	2.6.1	BMP 6.1	15
	2.6.2	BMP 6.2	16
	2.6.3	BMP 6.3	16
	2.6.4	BMP 6.4	16
3.0	Results of Inf	Formation Collected and Analyzed	16
4.0	Summary of I	New Stormwater Activities Planned for Permit Year 1	16
5.0	Changes in Id	lentified BMPs or Measurable Goals	17
	9		

6.0	Reliance on Other Government Entities	18
7.0	Approval Status of Qualifying Local Programs	18
8.0	Total Maximum Daily Loads (TMDLs) with Waste Load Allocations (WLAs) 8.1 WLAs	
	8.2 Stormwater Discharges and Pollutant Loadings	20
9.0	Identification of Illicit Discharges	21
10.0	Land-Disturbing Activities	21
11.0	Stormwater Management Facilities	21
12.0	Reliance on Any Applicable Third Parties	27
13.0	Public Comment Period for MS4 Program	27
	List of Tables	
Table	1 Permit Year 5 BMPs	3
	2 Public Education and Outreach on Stormwater Impacts BMPs.	
	3 Public Involvement/Participation BMPs	
	4 Summary of Adopt-A-Stream Participation	
	5 Illicit Discharge Detection and Elimination BMPs	
	6 Construction Site Stormwater Runoff Control BMPs	
	8 Pollution Prevention/Good Housekeeping BMPs	
	9 BMPs to Address Pollutants	
	10 Annual Stormwater Volume	
	11 As-Built Stormwater Management Facilities	
	12 Stormwater Management Facilities Under Construction	

Appendices

- Appendix A MS4 Program revised January 5, 2010
- Appendix B Public Outreach Material
- Appendix C Storm Sewer Map
- Appendix D Stormwater Management Facilities Database, Inspection and Maintenance Summary
- Appendix E City Yards Stormwater Pollution Prevention Plan
- Appendix F Training Materials
- Appendix G Illicit Discharge Documentation for Permit Year 5

A CD with the stormwater management facilities database is included at the end of Appendix D.

1.0 Introduction

This annual report was prepared by the Public Services Department, City of Winchester, Virginia, in accordance with Section II E of the General Permit (VAR04) for Discharges of Stormwater From Small Municipal Separate Storm Sewer Systems (MS4), effective July 9, 2008. As required under the permit, the City of Winchester reviewed its existing MS4 Program and revised the Program on January 8, 2009 to meet the conditions of the MS4 General Permit. This Program Plan was later revised on January 5, 2010 by the City to continue to meet the following goals:

- Reduce the discharge of pollutants to the "maximum extent practicable";
- Protect water quality; and
- Satisfy the appropriate water quality requirements of the Clean Water Act.

The Program addresses the six minimum control measures identified in the General Permit to reduce pollutants. For each of the minimum control measures listed below, the City identified Best Management Practices (BMPs), measurable goals, schedules, and responsible parties:

- Public Outreach and Education
- Public Participation and Involvement
- Illegal Discharge Detection and Elimination
- Construction Site Runoff Control
- Post-Construction Stormwater Management in New Development and Redevelopment
- Pollution Prevention and Good Housekeeping

This Program is the basis for the information presented in this annual report. A copy of the Program is included in Appendix A.

This annual report covers the period from July 1, 2012 through June 30, 2013.

The requirements for the annual report, as outlined in Section II E of the General Permit, are as follows:

- a) Background Information: Name and permit number of the program submitting the annual report, annual report permit year, modifications to any operator's department's roles and responsibilities, number of new MS4 outfalls and associated acreage by Hydrologic Unit Code (HUC) added during the permit year, and signed certification;
- b) Status of compliance with permit conditions, an assessment of the appropriateness of the identified BMPs and progress towards achieving the identified measurable goals for each of the minimum control measures;
- c) Results of information collected and analyzed, including monitoring data, if any during the reporting period;
- d) A summary of the stormwater activities the operator plans to undertake during the next reporting cycle;

- e) A change in the identified BMPs or measurable goals for any of the minimum control measures including steps to be taken to address any deficiencies;
- f) Notice that the operator is relying on another government entity to satisfy some of the permit obligations (if applicable);
- g) The approval status of any program pursuant to Section II C (if appropriate), or the progress towards achieving full approval of these programs;
- h) Information required pursuant to Section I B 9;
- i) The number of illicit discharges identified and the narrative on how they were controlled or eliminated pursuant to Section II B 3(f);
- j) Regulated land-disturbing activities data tracked under Section II 4 (c);
- k) All known permanent stormwater management facility data tracked under Section II B5(b)(6) submitted in a database format as shown in the June 29, 2009, letter from Virginia Department of Conservation and Recreation (DCR) to the City of Winchester;
- A list of any new or terminated signed agreements between the operator and any applicable third parties where the operator has entered into an agreement in order to implement minimum control measures or portions of minimum control measures; and
- m) Copies of any written comments received during a public comment period regarding the MS4 Program Plan or any modifications.

1.1 Background Information

This report is submitted by the Public Services Department, City of Winchester, Virginia, in accordance with General Permit Number VAR040053 for Permit Year 5. There have been no changes to the City's roles and responsibilities since the program was revised on January 5, 2010. In that update, the following changes in the Responsible Party Role for BMPs were reported:

- BMP 3.1 Continue hazardous spill response program and household hazardous waste collection. Responsible Party: Changed from City Engineer to City Refuse and Recycling Coordinator.
- BMP 6.2 Continue use of salt storage building and vehicle washing facility at City Yards. Responsible Party: Changed from City Engineer to Public Works Operations Superintendent.
- <u>BMP 6.4 Continue street sweeping program and track amount of litter and debris removed.</u> Responsible Party: Changed from City Engineer to Public Works Operations Superintendent.

No new regulated MS4 outfalls were discovered in the City or added to the City's storm sewer system map during this reporting year.

Each of the remaining reporting requirements is addressed in the following sections.

2.0 Status of Compliance with Year 5 Permit Conditions (July 1, 2012-June 30, 2013)

As part of the City's MS4 program, the City is required to track and implement BMPs, gauge the effectiveness of BMP goals, and otherwise achieve progress towards the overall goal of reducing pollutants. This section of the annual report contains information for ongoing and completed activities within this reporting period for each of the minimum control measures identified in the General Permit and the measures adopted by the City in its program plan. Table 1 provides a summary of the BMPs conducted on an annual basis during this permit cycle as well as those initiated and/or completed within this reporting period. The following sections contain a description of each minimum control measure and progress made towards achieving the designated goals.

Table 1- Permit Year 5 BMPs

Minimum Control Measure	ВМР
Public Education and Outreach	BMP 1.1: Continue broadcasting programs focused on stormwater
Public Education and Outreach	BMP 1.2: Continue disseminating stormwater information to the general public
Public Education and Outreach	BMP 1.3: Continue administering stormwater complaint hotline
Public Education and Outreach	BMP 1.4: Update and maintain stormwater information posted on City's website
Public Education and Outreach	BMP 1.5: Initiate formal program for presentations at elementary and high schools
Public Involvement/Participation	BMP 2.1: Continue encouraging participation in Adopt-A-Stream Program
Public Involvement/Participation	BMP 2.2: Post MS4 Permit and subsequent revisions to the City's website
Illicit Discharge Detection and Elimination	BMP 3.1: Continue hazardous spill response program and household hazardous waste collection
Illicit Discharge Detection and Elimination	BMP 3.2: Implement inspections of storm sewers within the City's five sub-watersheds; Hoge Run for Permit Year 5
Illicit Discharge Detection and Elimination	BMP 3.3: Continue enforcement of illicit connections, as needed, according to the City's Water Protection Ordinance
Illicit Discharge Detection and Elimination	BMP 3.4: Continue administering stormwater complaint hotline to identify illicit connections

Minimum Control Measure	ВМР
Illicit Discharge Detection and Elimination	BMP 3.5: Implement measurement of household waste reduction through tracking of tonnage of garbage and recycling materials collected
Illicit Discharge Detection and Elimination	BMP 3.6: Implement program to replace or slipline sanitary sewers and manholes
Construction Site Stormwater Runoff Control	BMP 4.1: Continue program to require construction site operators to control waste
Construction Site Stormwater Runoff Control	BMP 4.2: Continue maintaining DCR Erosion and Sediment Control plan review, inspection, and administration certification for a minimum of two City employees
Construction Site Stormwater Runoff Control	BMP 4.3: Continue enforcement of erosion and sediment control as well as stormwater management and water quality
Construction Site Stormwater Runoff Control	BMP 4.4: Continue administering stormwater complaint hotline to identify problems at construction sites
Construction Site Stormwater Runoff Control	BMP 4.5: Continue tracking regulated land disturbing activities
Post-construction Stormwater Management in New Development and	BMP 5.1: Continue enforcement of erosion and sediment control as well as stormwater management and water quality
Redevelopment Post-construction Stormwater Management in New Development and	BMP 5.2: Continue requiring BMP maintenance agreements for all privately owned water quality and quantity BMPs
Redevelopment Pollution Prevention/Good Housekeeping for Municipal Operators	BMP 6.1: Continue implementing City Yards Storm Water Pollution Prevention Plan (SWPPP) and update every 3 years
Pollution Prevention/Good Housekeeping for Municipal Operators	BMP 6.2: Continue use of salt storage building and vehicle washing facility at City Yards
Pollution Prevention/Good Housekeeping for Municipal Operators	BMP 6.3: Continue training of City employees on Environmental Management Systems (EMS)
Pollution Prevention/Good Housekeeping for Municipal Operators	BMP 6.4: Continue street sweeping program and track amount of litter and debris removed

2.1 Public Education and Outreach on Stormwater Impacts

The public education and outreach component was developed and incorporated into the City's Program to meet the programmatic component requirements of the General Permit. Table 2

describes the tasks, measurable goals, and status of the Public Education and Outreach on Stormwater Impacts BMPs. The objective of this component is to address the following goals:

- Distribute educational materials;
- Conduct community outreach to educate the public about the impacts of stormwater discharges on waterbodies; and
- Explain how to reduce pollutants in stormwater runoff.

Table 2- Public Education and Outreach on Stormwater Impacts BMPs

BMP	BMP Description	Measurable Goal	Status
1.1	Continue to provide access to	The City will provide access	Access to
	programs focused on stormwater	to the public announcement	"After the
		"After the Storm" on the	Storm"
		City's stormwater website. In	through the
		addition, the City will initiate	website was
		web access to programs	continued in
		focused on stormwater in early 2010	Permit Year 5
1.2	Continue disseminating	Estimate number of	Completed for
	information to general public	brochures distributed at the	Permit Year 5;
		Wellness Festival and Earth	ongoing
		Day Activities	activity
1.3	Continue administering	Number of calls received and	Completed for
	stormwater complaint hotline	the number of resolved and	Permit Year 5;
		unresolved complaints	ongoing
			activity
1.4	Update and maintain stormwater	Number of responses to the	Completed for
	information posted on City's	posting including calls to the	Permit Year 5;
	website	stormwater complaint	ongoing
		hotline, participation in the	activity
		Adopt-A-Stream Program,	
		and hits to the City's website	
1.5	Initiate formal program for	Number of responses to	Completed for
	presentations at elementary and	letters sent to targeted	Permit Year 5;
	high schools	schools and number of	ongoing
		schools that participate in the	activity
		program	

2.1.1 BMP 1.1: In 2010, the City incorporated access to the public informational video, "After the Storm," on the City's stormwater website at www.winchesterva.gov/engineering/stormwater.php. The video highlights three case studies where polluted runoff threatens watersheds used for recreation, commercial fisheries and navigation, and drinking water. Insight is provided into problems as well as solutions to today's water quality challenges. "After the Storm" also explains simple

steps citizens can follow to protect their local watershed. The City recently changed from broadcasting the program on the public access television channel to making it available on the City's website due to the fact that funding for the public access channel was eliminated by City Council. The website provides free information to citizens, households, public employees, and businesses. By changing the availability of this information from a limited broadcast schedule of four times per year on the public access channel to virtually unlimited availability on City's stormwater website, the City hopes to improve access and increase exposure to this important educational information.

The City's stormwater website recorded 231 page views during this permit period. Also during the permit period, no calls were received on the stormwater complaint hotline.

2.1.2 *BMP 1.2:* The City participated in the Wellness Festival on February 23, 2013. Approximately 250 informational brochures and stormwater-related materials were distributed at this event. The informational brochures relayed information about the City's stormwater complaint hotline and the City's Adopt-A-Stream Program, as well as other stormwater pollution information. Outreach material to promote the stormwater complaint hotline and the Adopt-A-Stream Program is included in Appendix B.

2.1.3 BMP 1.3: The City currently operates a stormwater complaint hotline. The hotline advertised the public on the City's website www.winchesterva.gov/engineering/stormwater.php. During this reporting period, no calls were received on the hotline, although the City did receive a complaint regarding a potential illicit discharge to the storm sewer system from a car rental business's vehicle washing operation (as reported in Section 2.3.3. below). A copy of the cease and desist notice sent to the property owner is included in Appendix G. In addition, outreach material to promote the stormwater complaint hotline is included in Appendix B. The City considered whether to distribute another utility bill insert advertising the stormwater complaint hotline during this permit year. Staff ultimately decided that an additional mailing is not warranted at this time, although distribution of a mailer will be considered again during the next permit cycle. The City will continue to support the hotline because it provides a mechanism to track and address any stormwater issues identified by the public.

2.1.4 BMP 1.4: The City has posted stormwater information on their website at http://www.winchesterva.gov/engineering/stormwater.php including information about the Adopt-A-Stream Program. Although no calls were received to the stormwater complaint hotline during the reporting period, the City did receive one complaint regarding a potential illicit discharge to the storm sewer system from a car rental business's vehicle washing operation (as reported in Section 2.3.3 below). In addition, the City recorded 231 page views on its stormwater website. The City also began posting stormwater-related information on the City's Facebook page during the permit year. Specifically, the City posted messages on at least seven occasions including flood warnings, storm system construction updates, notice of City Council deliberations regarding changes to the City's strategic plan, and similar notices. There were a number

of "likes" and comments posted by citizens in response to these posts. By utilizing this popular social media, the City hopes to better engage the public on stormwater issues.

2.1.5 BMP 1.5: The City Engineer continued the Watershed and Stormwater Educational Opportunities Program as part of the City's formal program of stormwater education at schools within the City. The Engineering Department offers educational talks on stormwater and related issues, including water pollution, water conservation, the water cycle and watersheds. The City will continue to pursue opportunities with City schools to educate students about stormwater management and related issues.

The following events and presentations were conducted during the current reporting period:

- A presentation was delivered to approximately 60 students (5th graders) on December 10, 2012 as part of the Winchester-Frederick County STARBASE program.
- A presentation was delivered to approximately 150 students (7th graders) at Daniel Morgan Middle School on November 14, 2012.
- A tree planting event was conducted with approximately 40 boy scouts on March 23, 2013.
- A presentation was delivered to approximately 40 Winchester Academy students (4th graders) and STARBASE program students (5th graders) on March 26, 2013.
- A presentation was delivered to approximately 10 special education students at Sherando High School on April 5, 2013.

2.2 Public Involvement/Participation

The objective of this control measure is to promote the availability of the MS4 program plan to the public for review and comment, provide access to the annual stormwater report, and to promote community engagement in activities that will increase public participation, reduce stormwater pollutants, and improve water quality.

The City continues to encourage public involvement in stormwater management activities through its formal Adopt-A-Stream Program. Approximately 50 flyers containing information about this program were distributed at workshops and events throughout the permit year. One organization participated in this program during the reporting period.

One hundred fifty (150) pet waste flyers were also distributed by the City of Winchester during Permit Year 5. This tri-fold brochure describes the impacts of pet waste on waterbodies, provisions of the City Code pertaining to pet waste, and how pet owners can lessen pet waste impacts. The citizens can also contact City staff regarding stormwater concerns or complaints through the City's stormwater complaint hotline. Copies of the Adopt-A-Stream Program flyer, pet waste brochure, and stormwater complaint hotline flyer are included in Appendix B. Table 3 describes the tasks, measurable goals, and status of the Public Involvement/Participation BMPs.

Table 3- Public Involvement/Participation BMPs

BMP	BMP Description	Measurable Goal	Status
2.1	Continue encouraging participation in	Adoption of five or	Completed for
	Adopt-A-Stream Program	more stream segments	Permit Year 5;
		in the five-year permit	ongoing
		cycle	program
2.2	Post the MS4 Permit and Subsequent	Post the MS4 Permit	Ongoing; The
	Revisions to the MS4 Program on the	and the current	current MS4
	City's Website	Program Plan on the	Program Plan
		website	dated January
			2010 is posted
			on the website
			and available to
			the public.

2.2.1 BMP 2.1: The City has posted information about the Adopt-A-Stream Program on their website at http://www.winchesterva.gov/engineering/adoptastream.php. Also included on the website is an invitation to join the program as well as a flyer detailing the steps to join the program. During the reporting period for Permit Year 5, one organization participated in one clean-up event as part of the Adopt-A-Stream Program.

Table 4- Summary of Adopt-A-Stream Participation

Participant	Stream Segment	Date of Clean Up	Bags of Debris Collected
Farris Family	Town Run	July 2012	12
	between Pall Mall		
	Street and Abrams		
	Creek		

2.2.2 *BMP* **2.2:** The current MS4 Program Plan for the City is posted on the City's website at www.winchesterva.gov/engineering/stormwater.php. The General Permit will be posted in Permit Year 5. The City's posting of the permit, program plan and annual reports provides an opportunity for review and comment by all interested parties and complies with all applicable freedom of information requirements.

2.3 Illicit Discharge Detection and Elimination

The goal of this minimum control measure is to develop, implement, and enforce a program to detect and eliminate illicit discharges into the municipal separate storm sewer system. To meet this goal, the operator of a small MS4 must develop and maintain an updated storm sewer map,

develop and implement procedures to detect illicit discharges and to monitor outfalls, and notify any downstream MS4 of physical interconnections. The tasks, measurable goals, and status of the Illicit Discharge Detection and Elimination BMPs are described in Table 5.

The City updates the storm sewer map on a continuous basis with the receipt of "as-built" development plans. A copy of the most recent storm sewer map is included in Appendix C.

Table 5- Illicit Discharge Detection and Elimination BMPs

BMP	BMP Description	Measurable Goal	Status
3.1	Continue hazardous spill response	Participation in the program	Completed for
	program and two household	and amount of waste collected	Permit Year 5;
	hazardous waste collection days	during events	ongoing program
	per month		
3.2	Implement inspections of storm	Inspect Hoge Run and present	Completed for
	sewers within the City's five	findings, including information	Permit Year 5*;
	subwatersheds	on any illicit connections	ongoing program
		identified and follow-up	
		actions completed or planned	
3.3	Continue enforcement of illicit	Track the number of calls to	Completed for
	connections, as needed, according	the stormwater complaint	Permit Year 5;
	to the City's Water Protection	hotline (and/or emergency	ongoing program
	Ordinance	number) that address illicit	
		connections. Track the	
		number of illicit connections	
		investigated and follow-up	
		actions completed or planned	
3.4	Continue administering	Track the response to the	Completed for
	stormwater complaint hotline to	stormwater complaint hotline,	Permit Year 5;
	identify illicit connections	including number of calls	ongoing program
		received, number of illicit	
		connections identified and	
		follow- up actions	
3.5	Implement measurement of	Measure the tonnage of	Completed for
	household waste reduction	garbage and recycling	Permit Year 5;
	through tracking of tonnage of	materials collected on annual	ongoing program
	garbage and recycling materials	basis. Track number of	
	collected	recycling bins distributed to	
		residents	

^{*} The City conducted dry weather inspections of Redbud Run during PY5 instead of Hoge Run. Hoge Run was inspected during PY4. Only 200 feet (approximately) of Redbud Run is located within the City limits.

BMP	BMP Description	Measurable Goal	Status
3.6	Implement inflow and infiltration	Track linear footage of	Completed for
	program to replace or slipline	sanitary sewer replacement and	Permit Year 5;
	sanitary sewers to prevent illicit	repairs and manhole	ongoing program
	discharge	replacement	

2.3.1 BMP 3.1: The City collaborates with Frederick County on a joint hazardous spill response program and a household hazardous waste collection program. Household hazardous waste such as insecticides, pesticides, pool chemicals, antifreeze, transmission fluid, car batteries, fluorescent and compact light tubes, paints, thinners, solvents and household cleaners are collected from residents for proper disposal. Several of the items collected are sent off for recycling. These collections are held on the first and third Wednesdays of each month from noon to 6 p.m. during the months of April through October at the landfill's citizens' convenience center.

In addition, citizens can drop off household refuse and recyclables at 11 citizens' convenience sites located throughout Frederick County. These centers offer these services to Frederick County and Winchester residents at no charge. Citizens' convenience sites are located throughout the County.

These sites include:

- Albin: Located on Indian Hollow Road (Route 679) just off North Frederick Pike
- Greenwood: Located at the intersection of Greenwood and Senseny Roads behind the fire hall
- Clearbrook: Located on Martinsburg Pike at Clearbrook Park
- Gainesboro: Located on Gainesboro Road (Route 684) off North Frederick Pike
- Shawneeland: Located on Bowman's Lane (Route 613)
- Round Hill: Located just off McFarland Road (Route 817) along Northwestern Pike
- Middletown: Located on Valley Pike at the Middletown truck scales
- Double Toll Gate: Located on Front Royal Pike, just south of the Route 340 intersection
- Regional Landfill: Located on Landfill Road off Sulphur Spring Road (Route 655); 2.2 miles from the intersection of Millwood Pike and Sulphur Spring Road
- Gore: Located just off Back Creek Road (Route 704)
- Stare Tannery: Located on Brill Road (Route 603)

Although the amount of material collected by the County was not reported by the County as of the date of this document, this is a popular program among residents. The City of Winchester will continue to support the County with this effort.

More information on household hazardous waste disposal is available on Frederick County's website at:

http://www.co.frederick.va.us/public_works/recycling_landfill/solid_waste.aspx

- **2.3.2** BMP 3.2: The City conducted dry weather inspections along Redbud Run on May 21, 2013. The inspection did not reveal any new outfalls or stream crossings. No illicit connections or discharges were found along this segment. There were no follow-up activities required as a result of dry weather inspections conducted along Hoge Run in Permit Year 4 since there were no illicit discharges identified at that time.
- **2.3.3** BMP 3.3: There were no illicit connection calls to the stormwater complaint hotline during this reporting cycle. However, the City did receive a complaint regarding a potential illicit discharge to the storm sewer system from a car rental business's vehicle washing operation. Contact with company management was attempted in-person by City inspectors on two occasions without success. The Department followed up by mailing a "cease and desist" letter to both the local office and corporate headquarters in January. No further complaints were received or discharges observed; therefore, no additional action was taken. A copy of documentation related to this incident is included in Appendix G.
- **2.3.4 BMP 3.4:** The stormwater complaint hotline was established for citizens to report problems with stormwater issues (such as flooding and erosion or water pollution), maintenance issues (such as clogged inlets or problems at stormwater ponds), and/or erosion and sediment control problems (such as failing silt fences at construction sites). It was also developed for citizens to report suspected stormwater violations such as unauthorized or illegal dumping of materials into streams and waterbodies. There were no illicit connection calls to the stormwater complaint hotline during this reporting cycle, although the City did receive a complaint regarding a potential illicit discharge to the storm sewer system from a car rental business's vehicle washing operation (as reported in Section 2.3.3. above). The results of the City's investigation and follow-up actions are described in Section 2.3.3.
- **2.3.5** *BMP 3.5:* The City has an established schedule for household trash and recycling pickup service for residents. This is a weekly service available to all residents whereby the City provides free recycling bins to residents. By providing the recycling service, the City reduces the amount of material that will be improperly disposed in the landfill or illegally dumped. In addition, the City provides weekly pickup of yard waste from March through January. This service also reduces the amount of material disposed in the landfill.

In this permit year, approximately 6,680.97 tons of household waste, 1,164.41 tons of yard waste and 2,159.93 tons of recycled materials (including scrap metal) were collected. The City distributed 1,318 recycling bins to residents and businesses, not including the downtown recycling bins or those that were distributed for special events.

2.3.6 BMP 3.6: The City has an established an inflow and infiltration abatement program to replace or slipline sanitary sewers and manholes, thus preventing illicit discharges to groundwater and streams. The City has implemented this BMP on an ongoing basis and will replace and slipline an average of 5,000 linear feet of sanitary sewer line per year. During Permit Year 5, the City replaced approximately 4,000 linear feet of sanitary sewer mains, replaced 43 sanitary sewer manholes and lined approximately 4,052 feet of sanitary sewer pipe.

2.4 Construction Site Stormwater Runoff Control

The goal of this minimum control measure is to develop, implement and enforce procedures to reduce pollutants in stormwater runoff which result from construction activities involving a land disturbance of one acre or greater. Table 6 describes the tasks, measurable goals, and status of the Construction Site Stormwater Runoff Control BMPs.

Table 6- Construction Site Stormwater Runoff Control BMPs

BMP	BMP Description	Measurable Goal	Status
4.1	Continue program to require	Percentage and number of	Completed
	construction site operators to control	construction sites that meet	for Permit
	waste	compliance requirements with	Year 5;
		first and follow-up, as needed,	ongoing
		site inspections	program
4.2	Continue maintaining DCR Erosion	The City will maintain two	Completed
	and Sediment Control plan review,	employees who are certified or	for Permit
	inspection, and administration	describe action taken if the	Year 5;
	certification for a minimum of two City	number drops below two.	ongoing
	employees		program
4.3	Continue enforcement of erosion and	Number of plans reviewed,	Completed
	sediment control as well as stormwater	number approved, and number	for Permit
	management and water quality	requiring a Virginia Pollutant	Year 5;
		Discharge Elimination System	ongoing
		(VPDES) permit	program
4.4	Continue administering stormwater	Track the number of	Completed
	complaint hotline to identify problems	complaints received from the	for Permit
	at construction sites	stormwater complaint hotline	Year 5;
		that are associated with	ongoing
		construction site problems	program
4.5	Continue tracking regulated land	Track the total number of	Completed
	disturbing activities	regulated disturbing activities	for Permit
		and total disturbed acreage for	Year 5;
		the reporting period	ongoing
			program

- **2.4.1 BMP 4.1:** The City's Water Protection Ordinance includes requirements for construction site operators to control waste. This task was measured by the percentage and number of construction sites that met compliance requirements with first and follow-up site inspections (if needed). For this reporting cycle, 90% of the construction sites inspected met the City's requirement for controlling waste upon a first inspection. 98% of construction sites inspected met the City's requirement for controlling waste upon a second inspection.
- **2.4.2** *BMP* **4.2**: The City currently has one program administrator, one combined administrator, and three inspectors on staff, all of whom maintain Virginia DCR Erosion and Sediment Control plan review, inspection, and administration certification, respectively. The City also has two professional engineers on staff qualified to review plans under the program.
- **2.4.3** *BMP 4.3:* The City monitors all construction activities occurring within the City limits as part of its erosion and sediment control program authorized by the Virginia Erosion and Sediment Control Law and Regulations. Construction activities are also monitored under the City's stormwater management program as authorized by the Virginia Stormwater Management Act and Regulations.

Within this reporting cycle:

- 30 construction plans were reviewed and 27 construction plans were approved by the City; and
- 5 of these plans required a VPDES permit.

During this reporting period, the City maintained an affirmative status of "consistent" from DCR.

- **2.4.4** BMP 4.4: During this reporting cycle, no complaints were received from the stormwater complaint hotline regarding construction site problems.
- **2.4.5** *BMP 4.5*: The land disturbing activities were tracked as plans and notifications were received. During this reporting period:
 - 20 land disturbing activities were reported; and
 - 19.88 acres were disturbed.

2.5 Post-construction Stormwater Management in New Development and Redevelopment

The goal of this minimum control measure is to develop and implement procedures for the inspection and maintenance of permanent structural and non-structural BMPs for both Citymaintained and privately-maintained facilities. The tasks, measurable goals, and status of the Post-Construction Stormwater Management BMPs are described in Table 7.

Table 7- Post-Construction Stormwater Management BMPs

BMP	BMP Description	Measurable Goal	Status
5.1	Continue enforcement	Track the type and number of BMPs	Completed for
	of erosion and sediment	installed, HUC of the BMPs, waterbody	Permit Year 5;
	control as well as	the BMP discharges to, number of acres	ongoing
	stormwater management	treated to the nearest tenth of an acre, and	program
	and water quality	inspection and maintenance schedules	
5.2	Continue requiring BMP	The number of BMPs inspected, the	Ongoing
	maintenance agreements	number in compliance with operation and	program
	for all privately-owned	maintenance requirements, and the	
	water quality and	number requiring action to correct	
	quantity BMPs	deficiencies	

2.5.1 BMP 5.1: All site plans are reviewed for water quality calculations and must show compliance with the Virginia Stormwater Management Regulations regarding the phosphorus reductions required for development and redevelopment projects.

Appendix D contains an inventory of the known structural BMPs that discharge to the small MS4. During this reporting period, one (1) new BMP was brought online. This information includes the project name, the applicant, whether the applicant is public or private, the tax map number, the ID number, date received, date signed by engineer, date signed by city attorney, date recorded, instrument number, BMP type, HUC, water body, acres treated, status, whether it is maintained and inspected, last inspection date and maintenance schedule.

2.5.2 BMP 5.2: BMP maintenance agreements are required for all privately owned water quality and water quantity BMPs. The City maintains a list of all permanent BMPs including those for which the City has and does not have an executed (i.e. signed) maintenance agreement with the owner. During this reporting period, the City continued an implementation program to notify all property owners of inspections required on an annual basis. A copy of the letter, BMP inspection form, and list of BMPs with and without executed maintenance agreements is included in Appendix D.

During this reporting period, 74 private BMPs on 55 sites were inspected through the City's BMP maintenance program. Seventy-one (71) of those BMPs were found to be in

compliance with operations and maintenance requirements, and copies of the inspection reports outlining the corrective actions required on the remaining 3 BMPs were sent to the owners. The City will continue to perform follow-up inspections on these BMPs.

2.6 Pollution Prevention/Good Housekeeping for Municipal Operations

The goal of this minimum control measure is to develop, implement, evaluate, and modify an operation, maintenance, and training program for municipal operations. This goal includes updating SWPPPs for City facilities, training City staff, and developing storm water pollution prevention protocols for City contractors. The tasks, measurable goals, and status of the Pollution Prevention/Good Housekeeping BMPs are described in Table 8.

Table 8- Pollution Prevention/Good Housekeeping BMPs

BMP	BMP Description	Measurable Goal	Status
6.1	Continue implementing City Yards SWPPP and update every 3 years	Quarterly visual monitoring, annual facility inspection, and updated SWPPP	Completed for Permit Year 5; ongoing
6.2	Continue use of salt storage building and vehicle washing facility at City Yards	Monthly City Yards inspection to observe that salt and vehicle washing are contained with the respective facilities and corrective measures taken if needed	Completed for Permit Year 5; ongoing program
6.3	Continue training of City employees on EMS	Train all employees	Completed for Permit Year 5; ongoing program
6.4	Continue street sweeping program and track amount of litter and debris removed	Track miles of streets swept annually during the reporting period	Completed for Permit Year 5; ongoing program

2.6.1 BMP 6.1: The City Yards, which is a storage and maintenance facility for heavy equipment and materials operated by the Public Works Department, has an approved SWPPP in place in order to limit discharges of pollutants to the storm sewer system. The plan outlines proposed improvements that will eliminate potential sources of pollution and provides recommendations to eliminate discharges of pollutants to streams and waterways. Standard Operating Procedures are included as part of the SWPPP. The SWPPP is reviewed and updated every three years. The SWPPP was updated most

recently in 2010 to include corrective measures needed as a result of site inspections. A copy of the SWPPP is included in Appendix E.

As required in VPDES Permit No. VAR050822 for this facility, quarterly visual monitoring was conducted on October 18, 2012, January 24, 2013, and April 23, 2013. The annual facility inspection was performed in conjunction with visual monitoring on January 16, 2013.

- **2.6.2** *BMP 6.2:* The City operates and maintains a salt storage and vehicle washing facility. The facility is in use as planned and designed. Inspections of the facility were conducted as part of the City Yard inspections on October 18, 2012, January 24, 2013 and April 23, 2013.
- **2.6.3 BMP 6.3:** The City requires all employees to attend a short training session on Environmental Management Systems (EMS) to raise the awareness among employees of environmental impacts associated with common work-related activities. Although no EMS training took place for City employees during the current reporting cycle, the City intends to update and implement a new EMS training program in the first year of the next permit cycle.
- **2.6.4 BMP 6.4:** City streets are swept on a regular basis to remove pollutants and improve appearance. During this reporting period, 3,532 lane miles of streets were swept.

3.0 Results of Information Collected and Analyzed

There are no requirements for monitoring or data analysis as part of this Program.

4.0 Summary of New Stormwater Activities Planned for Permit Year 1

The City of Winchester was recently issued coverage under the General Permit for Discharges of Stormwater from Small MS4s by the Commonwealth of Virginia for the permit beginning on July 1, 2013 and ending June 30, 2017. The City plans to update its program plan, minimum control measures and BMPs in accordance with the new small MS4 permit regulations adopted by the Commonwealth. The City's updated program will reflect new measures and program activities prescribed in Table 1 of 4VAC50-60-1240 for small MS4s during the first year of the 2013-2017 permit cycle.

In addition to these new activities, the City will continue with the following activities initiated in the previous five-year permit cycle as part of its ongoing MS4 program:

- BMP 1.1: Broadcasting programs focused on stormwater;
- BMP 1.2: Disseminating information to the general public;
- BMP 1.3: Administering the stormwater complaint hotline;

- BMP 1.4: Updating and maintaining stormwater information posted on City's website;
- BMP 1.5: Initiating the formal program for presentations at elementary and high schools;
- BMP 2.1: Encouraging participation in the Adopt-A-Stream Program;
- BMP 2.2: Posting the MS4 Permit and Subsequent Revisions to the City's Website;
- BMP 3.1: Conducting hazardous spill response program and two household hazardous waste collection days per month;
- BMP 3.2: Implementing inspections of storm sewers within the City's subwatersheds;
- BMP 3.3: Enforcing the prohibition of illicit connections, as needed, according to the City's Water Protection Ordinance;
- BMP 3.4: Administering the stormwater complaint hotline to identify illicit connections;
- BMP 3.5: Providing household trash and recycling services to residents;
- BMP 3.6: Conducting an inflow and infiltration abatement program to replace or slipline sanitary sewer system;
- BMP 4.1: Conducting a program to require construction site operators to control waste:
- BMP 4.2: Maintaining DCR Erosion and Sediment Control Plan review, inspection, and administration certification for a minimum of two City employees;
- BMP 4.3: Enforcing erosion and sediment control as well as stormwater management and water quality;
- BMP 4.4: Administering the stormwater complaint hotline to identify problems at construction sites;
- BMP 4.5: Tracking regulated land disturbing activities;
- BMP 5.1: Enforcing erosion and sediment control as well as stormwater management and water quality;
- BMP 5.2: Requiring BMP maintenance agreements for all privately-owned water quality and quantity BMPs;
- BMP 6.1: Conducting monitoring and annual inspections of the City Yards;
- BMP 6.2: Using salt storage building and vehicle washing facility at City Yards as designed;
- BMP 6.3: Training of City employees on EMS; and
- BMP 6.4: Street sweeping program and track amount of litter and debris removed.

5.0 Changes in Identified BMPs or Measurable Goals

BMP 1.1, "<u>Continue Airing TV Programs focused on Stormwater</u>", on the public access channel was discontinued. The City now makes this material available to citizens through a link on the City's website to the web video of "After the Storm" where citizens may view it. The City will post links to other stormwater videos as they become available.

BMP 1.3, "<u>Continue Administering Stormwater Complaint Hotline</u>", will be supplemented by posting the stormwater complaint hotline information on the City of Winchester's Facebook page. By using this popular social media, the City will be able to provide a large number of people with this information. The City plans to continue this activity.

BMP 3.5, "<u>Household Waste Reduction</u>", is a new BMP added to the Program Plan in January 2010. This BMP will track the tonnage of trash and recyclables collected in the City's residential trash pickup service.

BMP 3.6, "<u>Illicit Discharge Elimination</u>", is a new BMP added to the Program Plan in January 2010. This BMP is part of the City's inflow and infiltration abatement program to prevent illicit discharges from sanitary sewers from reaching streams or groundwater. This BMP will measure the linear feet of sanitary sewer replaced or lined, and sanitary manholes replaced.

6.0 Reliance on Other Government Entities

The City of Winchester does not rely on other government entities to meet the requirements of the VSMP General Permit.

7.0 Approval Status of Qualifying Local Programs

The Virginia Soil and Water Conservation Board evaluated the City's Erosion and Sediment Control Program in accordance with requirements of §10.1-561(E) of the Virginia Erosion and Sediment Control Law and 4VAC50-30-90(B) of Virginia Erosion and Sediment Control Regulations, and found the program to be consistent with the laws and regulations on September 20, 2007.

8.0 Total Maximum Daily Loads (TMDLs) with Waste Load Allocations (WLAs)

A TMDL, as defined by the Environmental Protection Agency, is a calculation of the maximum amount of a pollutant that a waterbody can receive and still meet water quality standards, and an allocation of that load among the various sources of that pollutant. Pollutant sources are characterized as either point sources that receive a WLA or nonpoint sources that receive a load allocation. Each state is responsible for developing TMDLs for all impaired waters within their jurisdiction.

Currently, implementation plans are being developed within Virginia to address the TMDLs developed for the drainage area of the Chesapeake Bay. This will include the MS4 Permit area for the City of Winchester. The City acknowledges that when these plans are finalized, the City will modify their Program Plan, as needed, to meet any new requirements. Also, the City will participate in the development of the implementation plans for these TMDLs.

8.1 WLAs

Within the City of Winchester, TMDLs and WLAs were developed and approved by the Virginia Soil and Water Conservation Board. The contributing drainage area for these loads

extends beyond the City's designated MS4 permit area. The TMDL WLAs for the City, as stated in the Virginia Stormwater Management Program (VSMP) Permit Registration Statement, dated January 5, 2010, are:

- 443 ton/year of sediment to Abrams Creek;
- 269.2 ton/year of sediment to the Lower Opequon Creek; and
- 19.4 x 10¹² cfu/year of bacteria to Abrams Creek.

A map showing the drainage areas to impaired streams for the City is included in Appendix A.

In January 2009, the City adopted an ordinance that included language on migratory and nonmigratory waterfowl. The purpose of the ordinance is to control the feeding and baiting of migratory and nonmigratory waterfowl in order to protect the public health and property and the water quality of lakes, ponds, rivers and streams in Winchester. The intent of the ordinance is to reduce the amount of fecal matter from waterfowl deposited in the water and on the adjacent shoreline and waterfront property caused in part by the feeding and baiting of these fowl by the public. This ordinance remains in effect and is enforced by the City.

The City continues to maintain several BMPs that address the identified WLAs in the TMDLs as required under the General Permit. Detailed information on the evaluation techniques and the measurements of success can be found in Section 2.0 of this report. Table 9 describes the activities, waterbody/reach, and pollutant of concern to address the identified WLAs in the TMDLs.

Table 9- BMPs to Address Pollutants

BMPs/Activities	Water Body/Reach	Pollutant(s) of Concern
Maintain stormwater complaint hotline to receive reports of bacterial contamination	Abrams Creek	Fecal Coliform
Sweep city streets on a regular basis to remove sediment and debris	Abrams Creek Lower Opequon Creek	Sediment
Continue program to require construction site operators to control waste	Abrams Creek Lower Opequon Creek	Sediment
Review all site plans for water quality calculations and show compliance with Virginia's stormwater management regulations regarding the phosphorus reductions required for development and redevelopment projects	Abrams Creek Lower Opequon Creek	Sediment
Continue program to replace or slipline sanitary sewers and manholes	Abrams Creek	Fecal coliform

BMPs/Activities	Water Body/Reach	Pollutant(s) of Concern
Continue program to provide household trash and recycling pickup service for residents	Abrams Creek	Fecal coliform
Continue to review stormwater management BMPs that improve water quality and inspect these as part of the City's annual inspection program.	Abrams Creek Lower Opequon Creek	Fecal Coliform, Sediment

8.2 Stormwater Discharges and Pollutant Loadings

Section I B(9)(b) of the General Permit calls for an estimate of the volume of stormwater discharged and quantity of WLA pollutant.

The quantity of WLA pollutants was computed for Abrams Creek and Redbud Run, a tributary to the Lower Opequon Creek, within the City. The quantities were computed by pro-rating the total WLA for sediment and bacteria for Abrams Creek and the Lower Opequon Creek by the length of impaired stream within the City's MS4 area to the total length of impaired stream. This results in the following quantities:

- 129.7 tons/year of sediment for Abrams Creek
- 12 tons/year of sediment for Redbud Run
- 2,528 x 10¹² cfu/year of bacteria for Abrams Creek

This methodology does not account for land use or for any BMPs that are in place within the City's MS4 area. In Permit Year 5, the City examined the methodology used to determine the WLAs but did not propose revised WLAs for the Winchester MS4 area.

The estimated annual volume of stormwater was derived using the Simple Method approach for the five watersheds within the City as shown in Table 10. The volume of runoff represented in the table below uses readily available Geographic Information System (GIS) data to derive the percent impervious cover and does not subtract portions of the City that are permitted under separate National Pollution Discharge Elimination Systems permits (e.g. Virginia Department of Transportation MS4 Permit). These volumes are subject to revision as additional information is made available and processed.

Table 10- Annual Stormwater Volume

Description	Discharge to Impaired Waters?	Area (acres)	Impervious (%)	Runoff Coefficient	Runoff Volume (ft ³)
MS4 to Redbud					
Run	Yes	167	42	0.428	10,041,020

Description	Discharge to Impaired Waters?	Area (acres)	Impervious (%)	Runoff Coefficient	Runoff Volume (ft ³)
MS4 to Town Run	Yes	2,068	33	0.347	100,808,604
MS4 to Abrams Creek (excluding Town Run)	Yes	2,450	41	0.419	144,210,771
MS4 to Buffalo Lick Run	No	789	33	0.347	38,461,310
MS4 to Hoge Run	No	422	29	0.311	18,437,007
Total		5,896			311,958,711

9.0 Identification of Illicit Discharges

In accordance with Section II B(3)(f), Illicit Discharge Detection and Elimination, the City is required to track the number of illicit discharges identified and how they were controlled or eliminated. The City identifies illicit discharges through its stormwater complaint hotline. During this reporting period, there were no stormwater complaints received on the City's hotline.

10.0 Land Disturbing Activities

In accordance with Section II B(4)(c), Construction Site Stormwater Runoff Control, of the General Permit, the City must track regulated land-disturbing activities for the reporting period. During this reporting period, a total of 20 land-disturbing activities were recorded for a total disturbance of 19.88 acres.

11.0 Stormwater Management Facilities

In accordance with Section II B(5)(b)(6), Post-construction Stormwater Management in New Development and Redevelopment, the City must track all known permanent stormwater management facilities that discharge to the regulated MS4. Table 11 contains the required information for all as-built facilities and Table 12 provides information on stormwater facilities that are under construction.

Table 11- As-Built Stormwater Management Facilities

Facility	Type	HUC	Impaired receiving waters	Acres Treated
804 Amherst Street	Pervious Pavement, Grass Swales	PU17	Abrams Creek	0.12
812 Amherst Street	Pervious Pavement	PU17	Abrams Creek	0.19

Facility	Туре	HUC	Impaired receiving	Acres
020 4 1	D : D	DIII	waters	Treated
830 Amherst Street	Pervious Pavement	PU17	Abrams Creek	0.19
Aiken Strip Mall	SWM Pond	PU16	Opequon Creek-Buffalo	6.0
All D. L. M. I	CHILLD 1	DILL	Lick Run	0.0
All Points Warehouse	SWM Pond	PU16	Opequon Creek-Hoge Run	8.8
Allston Mews	SWM Pond	PU16	Opequon Creek-Buffalo Lick Run	1.5
American Woodmark	SWM Pond	PU16	Opequon Creek-Hoge Run	2.6
Amherst St. CVS	SWM Pond	PU17	Abrams Creek	43.5
Bank of Clarke	Downstream	PU17	Abrams Creek	1.12
County	Defender			
Battle Park Estates	SWM Pond	PU16	Opequon Creek-Hoge Run	35.6
Berryville Ave. CVS	Underground	PU17	Abrams Creek	1.1
•	Detention			
Burke Center	SWM Pond	PU17	Abrams Creek	7.1
Byrd Office Building	SWM Pond	PU16	Opequon Creek-Buffalo Lick Run	2.06
Castleman	Underground	PU17	Abrams Creek	6.39
Subdivision	Detention			
Cedar Creek Grade (a)	Filterra Units	PU17	Abrams Creek	2.7
Cedar Creek Grade (b)	Filterra Units	PU17	Abrams Creek	2.7
Centre at Winchester	SWM Pond	PU17	Abrams Creek	8.5
Commonwealth Plaza	Filterra	PU17	Abrams Creek	0.17
- Phase 3				
Cottages at Willow	SWM Pond	PU17	Abrams Creek	40.6
Lawn				
Dermatology	SWM Pond	PU17	Abrams Creek	5.2
Associates				
Drissi Plaza	Underground	PU17	Abrams Creek	2.1
	Detention			
FCPS Admin Annex	Rain Garden,	PU17	Abrams Creek	0.2
	Infiltration Swale			
FCPS Admin Building	Filterra Units	PU17	Abrams Creek	0.2
Addition				
Fern Adams Building	Underground	PU17	Abrams Creek	0.47
	Detention			
Frederick Douglas School	SWM Pond	PU16	Opequon Creek-Buffalo	78.9
	CWM Dond	DI 117	Lick Run	50.5
Friendship Fire Hall	SWM Pond	PU17	Abrams Creek	50.5
Ft. Collier Rd. Food	SWM Pond	PU17	Abrams Creek	20.2
Lion Coorge Washington	Filtomo IInito	DI 117	Alamana Cua ala	0.2
George Washington	Filterra Units	PU17	Abrams Creek	0.2
Autopark				

Facility	Type	HUC	Impaired receiving waters	Acres Treated
Harvest Drive Medical	Filterra Units & Infiltration Pavers	PU17	Abrams Creek	7.1
Henkel-Harris	SWM Pond	PU16	Opequon Creek-Buffalo Lick Run	30.1
High End Automotive	SWM Pond, Rain Garden	PU16	Opequon Creek-Hoge Run	0.5
Hilton Garden Inn	Underground Detention	PU17	Abrams Creek	5.5
Hirschberg Office Building	Infiltration	PU17	Abrams Creek	1.1
History and Tourism Center	Rain Garden	PU17	Abrams Creek	3.4
HN Funkhouser	SWM Pond, Grass Swale	PU17	Abrams Creek	1.9
Hope Drive Site Plan	SWM Pond	PU16	Opequon Creek-Buffalo Lick Run	2.69
Hope Drive Subdivision	SWM Pond	PU17	Abrams Creek	66.0
Islamic Society of Winchester	Pervious Pavement	PU17	Abrams Creek	
JD Byrider	SWM Pond	PU 17	Abrams Creek	1.41
John Handley High School	Underground Detention	PU17	Abrams Creek	8.2
Jubal Early Plaza Lot I-Lot 2	Detention Pond	PU17	Abrams Creek	4.22
Jubal Early Plaza II- Lot 9	Detention Pond	PU17	Abrams Creek	4.22
KSR LLC	Sand Filter	PU17	Abrams Creek	0.17
Limestone Court	SWM Pond	PU17	Abrams Creek	18.3
Linden Drive Office Park	Detention Pond	PU 17	Abrams Creek	2.13
Linden Heights Animal Hospital	Rain Garden	PU 17	Abrams Creek	1.34
Linden Medical Center	Detention Pond	PU17	Abrams Creek	4.4
Lowes	SWM Pond	PU17	Abrams Creek	19.7
Madison Center	Rain Garden, Underground Storage	PU17	Abrams Creek	2.6
Madison Place I	Detention Pond	PU16	Opequon Creek-Buffalo Lick Run	5.53

Facility	Туре	HUC	Impaired receiving	Acres
M-D1-12	II., 4	DI 117	waters	Treated
McDonald's-	Underground Detention	PU17	Abrams Creek	0.6
Berryville Ave	SWM Pond	PU17	Alamana Craals	3.2
McKinley Office	S W WI Pond	PU1/	Abrams Creek	3.2
Building	E114	DI 117	Alexander Constant	0.57
Medical Circle	Filterras,	PU17	Abrams Creek	0.57
Imaging	Underground			
N/ 1 TT'11	Detention	DI 117	A1 C 1	
Morlyn Hills	Wetlands,	PU17	Abrams Creek	
Subdivision	Retention Pond	DIIIO	D II I D	1.6
Northside Station	Infiltration Gallery	PU18	Redbud Run	1.6
Omps Pet Crematory	Vegetated Filter Strip, Rain Garden	PU17	Abrams Creek	4.57
Orchard Hill Section	General	PU17	Abrams Creek	1.2
7A	Infiltration			
Orchard Terrace	SWM Pond	PU18	Opequon Creek-Redbud	6.4
		1010	Run	
Our Health-Phase II	Porous Pavement	PU17	Abrams Creek	0.08
Panera	Filterra Units &	PU16	Opequon Creek-Buffalo	1.5
1 411414	Water Quality	1010	Lick Run	
	Basins			
Park Place	SWM Pond	PU17	Abrams Creek	33.1
Patriot Collision	SWM Pond	PU16	Opequon Creek-Hoge	1.2
Center		1010	Creek	1.2
Pine-Burke	Underground	PU17	Abrams Creek	0.47
Apartments Phase I	Detention	1017		
Popeye's	Underground	PU17	Opequon Creek-Buffalo	0.93
	Detention		Lick Run	
Robinson School	SWM Pond	PU17	Abrams Creek	25.2
Rolling Hills Park	SWM Pond	PU16	Opequon Creek-Buffalo	4.5
			Lick Run	
Rolling Hills	Detention Pond	PU16	Opequon Creek-Buffalo	54.7
Subdivision			Lick Run	
Rubbermaid Building	StormFilter &	PU17	Abrams Creek	171.0
Expansion	SWM Pond			
Rubbermaid Storage	2Grass Swales	PU17	Abrams Creek	0.76
Area				
Saturn of Winchester	SWM Pond	PU16	Opequon Creek-Hoge Run	3.8
Selma Medical	SWM Pond	PU17	Abrams Creek	7.5
Shawnee Fire	SWM Pond	PU17	Abrams Creek	20.3
Department				
Sorrel Court	SWM Pond	PU16	Opequon Creek-Buffalo	4.8
			Lick Run	

Facility	Туре	HUC	Impaired receiving	Acres
Tuemey	Type		waters	Treated
Spanish United	Pervious	PU16	Abrams Creek	0.23
Pentecostal Church	Pavement,			
C	Infiltration Ditches	DITIC	A 1 C1-	1.5
Spencer Square	Detention Pond	PU16	Abrams Creek	1.5
Stonecrest Village	SWM Pond	PU16	Opequon Creek-Buffalo Lick Run	87.0
Stutzman Body Shop	Infiltration Gallery	PU16	Opequon Creek-Buffalo Lick Run	1.1
SU Sarah's Glen	Pervious Pavement	PU17	Abrams Creek	0.4
SU Student Center Addendum	Pervious Pavement	PU17	Abrams Creek	0.4
Summerfield Apartments	SWM Pond	PU17	Abrams Creek	5.4
Sun Trust Bank	Underground Detention	PU17	Abrams Creek	1.0
TGI Friday's & Glaize PVR	Downstream Defenders & Infiltration Ponds	PU16	Opequon Creek-Buffalo Lick Run	2.9
The Corners I and II	Infiltration Gallery	PU17	Abrams Creek	3.1
Timberlake Office Building	Filterra Units	PU17	Abrams Creek	0.5
Trinity Auto Center	Bioretention	PU17	Abrams Creek	0.67
Trinity Express Lube	SWM Pond	PU17	Abrams Creek	0.81
Valley Ave. Food Lion	SWM Pond	PU17	Abrams Creek	20.7
Valley Mortgage	SWM Pond	PU16	Opequon Creek-Buffalo Lick Run	58.0
Valor Drive Site Plan	SWM Pond	PU17	Abrams Creek	3.44
Valor View Shopping Center	Underground Detention, Rain Garden	PU17	Abrams Creek	1.48
Wal-Mart	SWM Pond	PU17	Abrams Creek	19.4
Walnut Street	Grass Swale	PU17	Opequon Creek	1.24
Extension Subdivision				
War Memorial	Rain Garden	PU17	Abrams Creek	0.5
Building Westridge Section 1	SWM Pond	PU17	Abrams Creek	9.2
Westridge Section 2	SWM Pond	PU17	Abrams Creek Abrams Creek	15.1
Whittier Ponding Basin	SWM Pond	PU17	Abrams Creek	124.7

Facility	Type	HUC	Impaired receiving waters	Acres Treated
Winchester Medical Center	SWM Pond	PU17	Abrams Creek	171

Table 12- Stormwater Management Facilities Under Construction

Facility	Туре	HUC	Impaired receiving waters	Acres Treated
BSW Investments	Rain garden	PU17	Abrams Creek	0.16
Commercial Street Used Cars	Underground Detention	PU17	Abrams Creek	0.7
Craun Property	Filterra	PU17	Abrams Creek	NA
East Tevis Street Extension	WQ Ponds	PU17	Abrams Creek	76.0
Elite Settlements	Pervious Pavement	PU17	Abrams Creek	0.1
Featherbed Lane- Lot 3	Filterra, Rain Garden	PU17	Abrams Creek	1.14
Five Star Auto Spa	Filterra	PU17	Abrams Creek	0.11
G&M Music	Rain Garden	PU17	Abrams Creek	0.15
Glaize Pleasant Valley Commercial	Filterra Units	NA	NA	NA
Jenkins-Cooper	Detention Pond	PU16	Opequon Creek-Hoge Run	0.66
Meddent Center	Rain Garden	PU17	Abrams Creek	0.4
Shawnee Drive Business Park	SWM Pond	NA	NA	NA
South Valley Plaza	Filterra Units	PU16	Opequon Creek- Sulphur Spring Run	3.1
St. James Place	Rain Garden	PU17	Abrams Creek	0.4
Star Beauty School	Rain Garden	PU17	Abrams Creek	0.37
Whitacre Property	Filterra Unit	PU17	Abrams Creek	NA

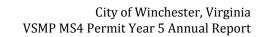
12.0 Reliance on Any Applicable Third Parties

The City of Winchester does not rely on third parties to meet the requirements of the VSMP MS4 General Permit.

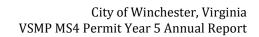
13.0 Public Comment Period for MS4 Program

A formal Public Comment Period for the Program was not initiated by the City. The Program is available on the City's website and comments are welcome at any time from the public. To date, no written comments have been received.

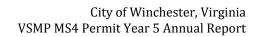
The City of Winchester believes the BMPs set forth in the current MS4 Program Plan are effective and fulfill the requirements of the MS4 Permit for the City.



Appendix A. MS4 Program (revised January 5, 2010)



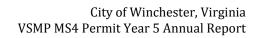




Appendix C. Storm Sewer Map

City of Winchester, Virginia VSMP MS4 Permit Year 5 Annual Report
Appendix D. Stormwater Management Facilities Database, Inspection, and Maintenance Summary

City of Winchester, Virginia VSMP MS4 Permit Year 5 Annual Report
Appendix E. City Yards Stormwater Pollution Prevention Plan



Appendix F. Training Materials

City of Winchester, Virginia VSMP MS4 Permit Year 5 Annual Report
Appendix G. Illicit Discharge Documentation for Permit Year 5